

Neighborhood Report



Serene Knell, BROKER, REALTOR® Simply Sell Now 119 Drum Hill Rd Suite 343 Chelmsford, MA 01824 Office: 978.726.0261

Fax: 978.236.7257

email: serene@simplysellnow.com Web: www.simplysellnow.com





Personal and Professional Information



Serene Knell

Affiliation

Simply Sell Now 119 Drum Hill Rd Suite 343 Chelmsford, MA 01824

Office: 978.726.0261 Fax: 978.236.7257



Experience

Century 21 Commonwealth
Century 21 Heritage
Century 21 DeAnn Group
Boston Globe (Marketing Division)
DGA (Sr. Operation Mgr/Marketing Firm)
Radio City Music Hall (Production)
Apollo Theatre (Production/Staging)
CBS (Television Production/Line Producer)
Meadowlands Arena (Stage Manager)
Serene Hands (Neuromuscular Sports Massage Therapist)

Personal Information

Simply Sell Now is licensed in Massachusetts and New Hampshire. As licensed Realtors we are also members of Massachusetts Association of Realtors, National Association of Realtors and Northeast Association of Realtors.

L. Serene Knell was born and raised in Chelmsford, Massachusetts yet spread her wings and made her home in New York City where she worked her way up the ladder in the entertainment industry working at Radio City Music Hall, Apollo Theatre and Giants Stadium/Continental Airlines Arena as well as the Beacon and other theatrical venues in the capacity of Production Manager, Stage Manager and Director. Her ability to assess a situation and remedy any obstacles with her positive attitude and integrity raised the bar for those who worked by her and for her. Problem solving accompanied by creativity was just what the entertainment industry craved as she was hired to run television shows in Hollywood and made it her home for over seven years. Organization, engaging marketing skills and constantly reinventing herself allowed for a very successful career in such a cut throat business. Serene moved back to Chelmsford 6 years ago so her now adult son could



Personal and Professional Information



get to know his extended family and she has applied everything that has brought her success to the industry of Real Estate. Serene worked with Century 21 for many years while she assisted, educated and guided her Buyers and Sellers through each transaction. The ability to relieve their stress and ensure a negotiation goes from conception to closing is imperative for a sale or purchase of such monetary value and emotional magnitude. The art of listening is vital to being successful. Great ideas mean nothing if not executed properly. Most importantly the ability to communicate in a likable manner and encourage everyone involved to do their part successfully requires someone such as Serene to see a transaction through to the end. There is always a Buyer and there is always a Seller... it's about proactively seeking the one out for the other through every possible venue and ingenious marketing skills that are true and not just a gimmick.

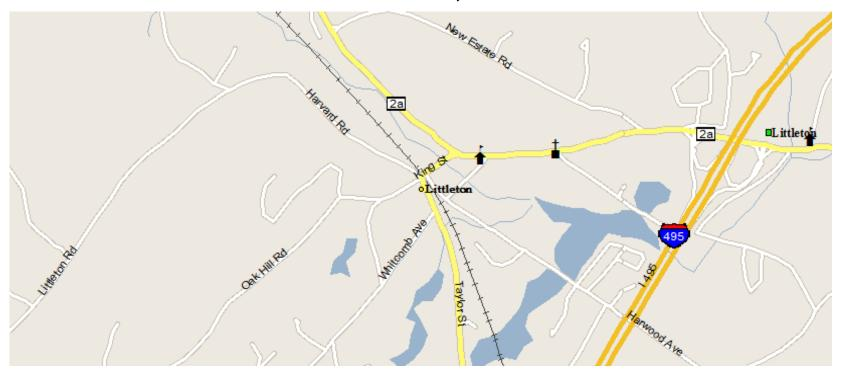
Serene has also flipped many properties over the years which has given her extensive knowledge on the bones of a home. She knows what to look for that may cause a red flag when buying or selling. How to make minor changes that will give you a major return and how to properly stage a home that makes the difference of selling in a timely manner and setting your home apart from the rest. These skills made her client base grow quickly. Serene continues to educate herself so she can educate her clients and eventually she became a Broker and started Simply Sell Now.com which is exactly what it's name states. Simply Sell Now opened in April of 2007 and was created for Serene to utilize all of her creative marketing skills to enable her clients to accomplish their goals. Serene is the Broker/Owner and has chosen not to hire additional agents so she can focus on what she loves to do...work with her clients directly!

Make today a Great Day!





LITTLETON, MA






Neighborhood Facts



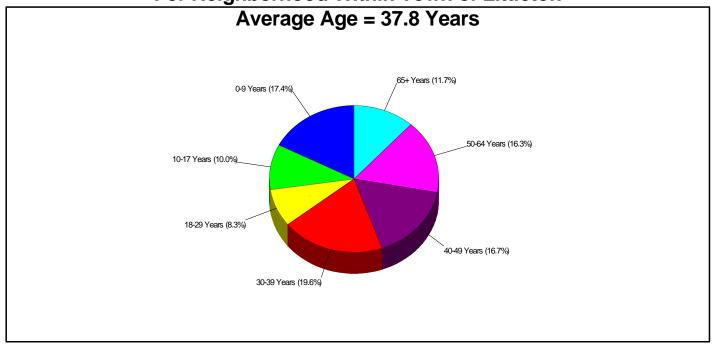
Neighborhood Facts



Income For Neighborhood Within Town of Littleton



Age Breakdown For Neighborhood Within Town of Littleton

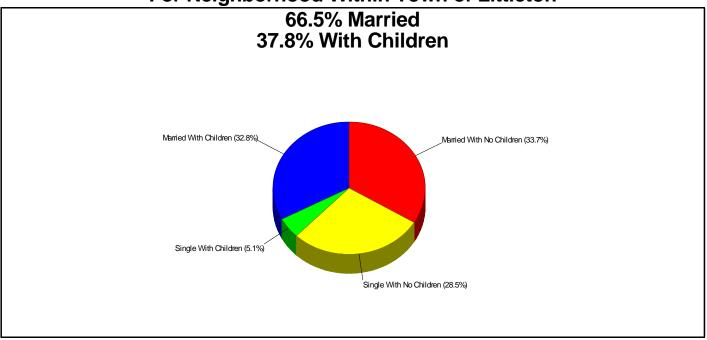




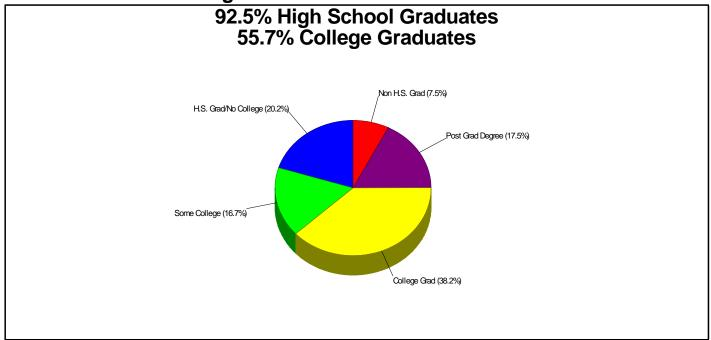
Neighborhood Facts



Household Characteristics For Neighborhood Within Town of Littleton



Adult Education Level For Neighborhood Within Town of Littleton

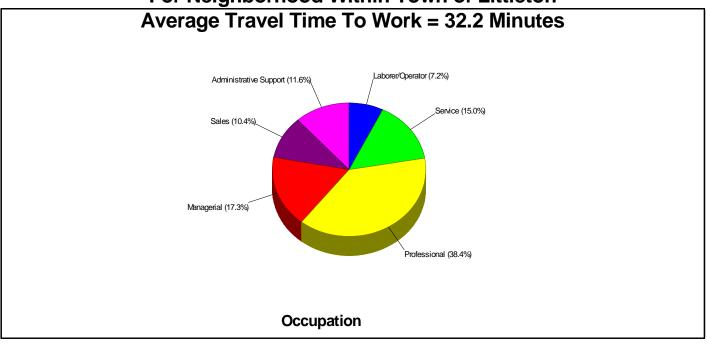




Neighborhood Facts



EmploymentFor Neighborhood Within Town of Littleton







Area Facts





Income For Town of Littleton

State Income Ranking

81st Percentile

Median Income

\$76,923

National Income Ranking

91st Percentile

State Income Ranking

81st Percentile

Average Income Households With Children National Income Ranking

\$107,156

91st Percentile

Population For Town of Littleton

Population = 8,148 Land Area = 16.6 Square Miles

State Density Ranking

14th Percentile

Population Density 490

Persons Per Square Mile **National Density Ranking**

34th Percentile

State Growth Ranking

35th Percentile

Population Growth Rate

-0.1% Annualized (Last 5 Years) National Growth Ranking

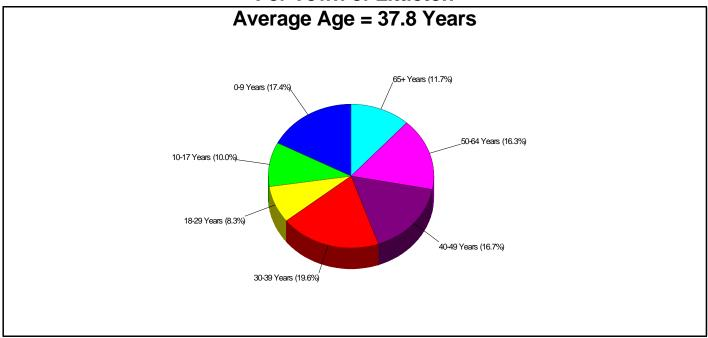
24th Percentile

Prepared by Serene Knell, BROKER, REALTOR®

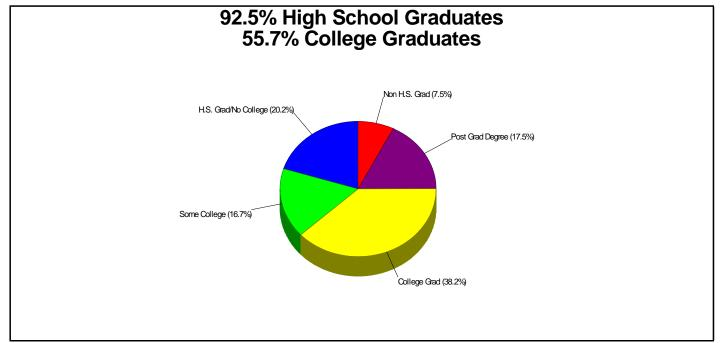




Age Breakdown For Town of Littleton



Adult Education Level For Town of Littleton

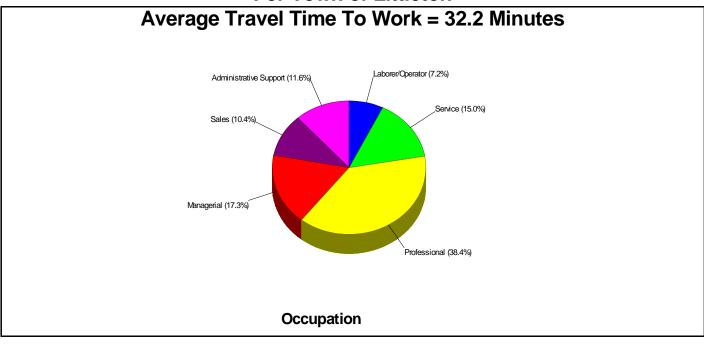




Area Facts



Employment For Town of Littleton







School Information





General Facts FOR LITTLETON

LITTLETON 33 SHATTUCK ST. LITTLETON, MA 01460

Type: (978)486-8951 Independent Local District

Grade Range: PK - 12

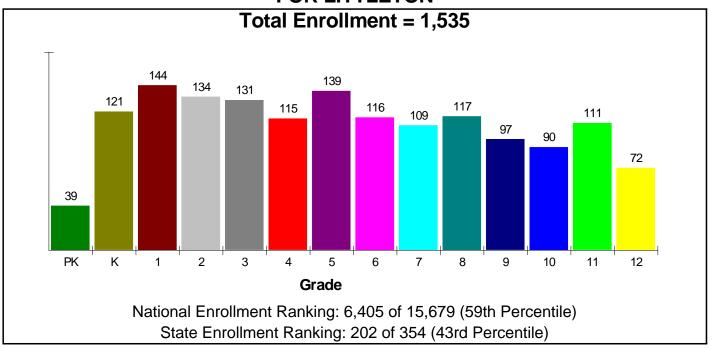
Schools:

Teacher:
Students:
Student/Teacher Ratio:

106
14.5 To 1

Student/Librarian Ratio: 1,535.0 To 1 Secondary Student/Guidance Ratio: 123.3 To 1

Student Enrollment By Grade FOR LITTLETON

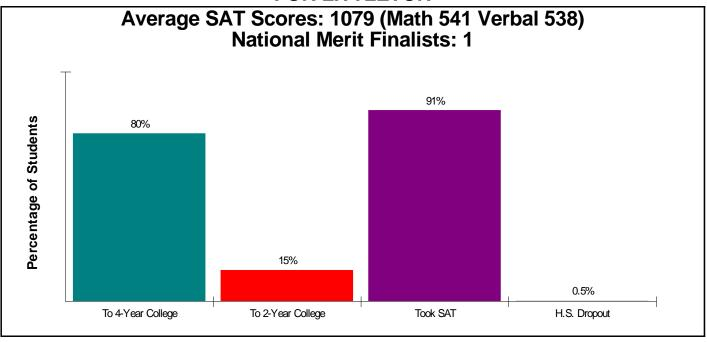


Prepared by Serene Knell, BROKER, REALTOR®

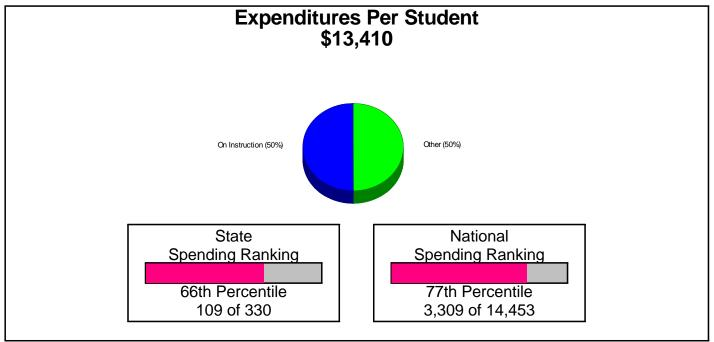




High School Statistics FOR LITTLETON



School Expenditures FOR LITTLETON

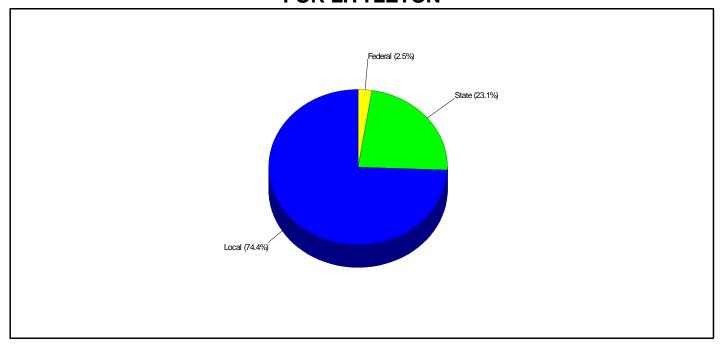


Prepared by Serene Knell, BROKER, REALTOR®





School Funding FOR LITTLETON







Public Schools for District

LITTLETON HIGH SCHOOL Phone: (978)952-2555

56 KING STREET, LITTLETON, MA 01460 Grades: 9 - 12

Distance from Subject:0.2 MilesSchool Type:RegularStudent/Teacher Ratio:11.6 to 1Students/Teachers:348/30Mascot:TigersSchool Colors:Gold & NavyAverage SAT:1079 (Math 541 Verbal 538)Graduates To 2-Year College:15.0%

Students Taking SAT: 91.0% Graduates To 4-Year College: 80.0% National Merit Finalists: 1

RUSSELL ST ELEMENTARY SCHOOL Phone: (978)486-3134

RUSSELL STREET, LITTLETON, MA 01460 Grades: 3 - 5

Distance from Subject:1.2 MilesSchool Type:RegularStudent/Teacher Ratio:14.4 to 1Students/Teachers:361/25Mascot:TigersSchool Colors:Gold & Royal

LITTLETON MIDDLE SCHOOL Phone: (978)486-8938

55 RUSSELL STREET, LITTLETON, MA 01460 Grades: 6 - 8

 Distance from Subject:
 1.6 Miles
 School Type:
 Regular

 Student/Teacher Ratio:
 13.8 to 1
 Students/Teachers:
 318/23

 Mascot:
 Tigers
 School Colors:
 Gold & Navy

SHAKER LANE ELEMENTARY SCHOOL Phone: (978)486-3959

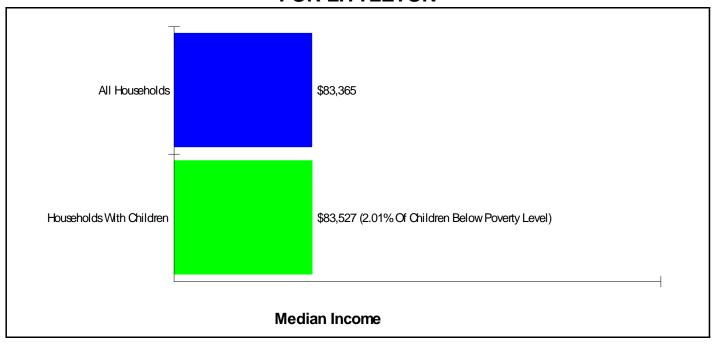
35 SHAKER LANE, LITTLETON, MA 01460 Grades: PK - 2

Distance from Subject:3.0 MilesSchool Type:RegularStudent/Teacher Ratio:14.9 to 1Students/Teachers:416/28Mascot:TigersSchool Colors:Gold & Royal

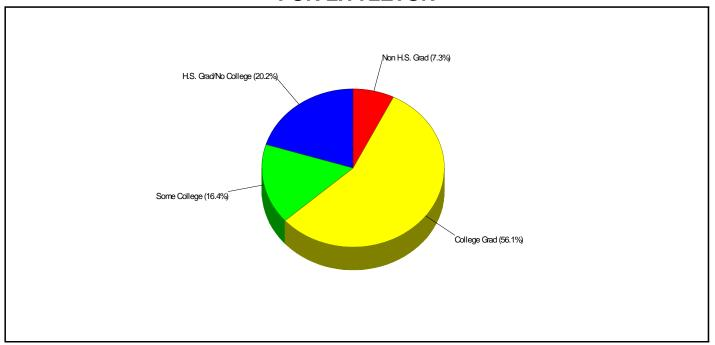




Income FOR LITTLETON



Parent Education Level FOR LITTLETON





(978) 486 - 9227

Κ

(978)692-1030

Private Schools

Private School Enrollment= 12.31% within School District

LITTLETON GIRLS HSE[DARE] Phone:

PO Box 2335, LITTLETON, MA 01460 Grades: Ungraded

School Type: Regular Distance from Subject: 1.8 Miles Gender: All-Female Affiliation: Nonsectarian Student/Teacher Ratio: 3.6 to 1 Students: 10

Student/ Homeroom Ratio: 1.1 School Colors: Royal & White

ALPHA OMEGA Phone: (978)486-8919

544 Newtowne Rd, LITTLETON, MA 01460 Grades: 6 - 12

School Type: Special Education Distance from Subject: 2.6 Miles Gender: All-Male Affiliation: Nonsectarian

Student/Teacher Ratio: 5.4 to 1 Students: Student/ Homeroom Ratio: 2.3

School Colors: Royal & White Enrollment By Grade: UG-7 6-1 8-5 9-2 11-4 12-2

Enrollment By Grade: UG-10

ACORN CHILD CARE CENTER Phone: (978) 486-3346

439 LITTLETON ROAD, WESTFORD, MA 01886 Grades:

School Type: Early Childhood Distance from Subject: 2.8 Miles Gender: Coed Affiliation:

Nonsectarian Student/Teacher Ratio: 6.0 to 1 Students: 6 Enrollment By Grade: K-6

OAK MEADOW MONTESSORI SCHOOL (978)486-9874 Phone:

2 Pickard Ln, LITTLETON, MA 01460 Grades: PK - 8

School Type: Montessori Distance from Subject: 3.5 Miles Gender: Coed Affiliation: Nonsectarian

Student/Teacher Ratio: 8.1 to 1 Students: 249 Student/ Homeroom Ratio: 249.0

Enrollment By Grade: PK-110 K-30 1-22 2-22 3-16 4-18 5-12 6-6 7-10

NEXT GENERATION CHILDRENS CENTER Phone:

9 POWER ROAD, WESTFORD, MA 01886 Grades: PK - K School Type: Early Childhood

Distance from Subject: 4.0 Miles Gender: Coed Affiliation: Nonsectarian Student/Teacher Ratio: 50.5 to 1

Students: 240 Enrollment By Grade: UG-170 PK-48 K-22





Private Schools

Private School Enrollment= 12.31% within School District

VILLAGE NURSERY SCHOOL

Phone: Grades: (978) 456-3993

40 POOR FARNM ROAD, HARVARD, MA 01451

Early Childhood School Type:

PK - K

Distance from Subject: 4.1 Miles Affiliation: Nonsectarian

Gender: Coed Student/Teacher Ratio: 6.2 to 1

Students: 78 Enrollment By Grade: PK-70 K-8

Phone:

(978)448-6179

GROTON COMMUNITY SCHOOL

School Type:

Grades: Not Given

PK - K

Distance from Subject: 4.8 Miles Affiliation: Nonsectarian Students: 195

Gender: Student/Teacher Ratio: 8.9 to 1

Enrollment By Grade: PK-179 K-16

(978) 263-0337

PK - 8

MT. CALVARY CHRISTIAN SCHOOL 472 MASSACHUSETTS, ACTON, MA 01720

Phone: Grades: Early Childhood

PK - K

Distance from Subject: 5.0 Miles Affiliation: Lutheran Church

School Type: Gender:

Coed

Students:

96 Enrollment By Grade: PK-82 K-14 Student/Teacher Ratio: 11.2 to 1

COUNTRY DAY SCHOOL OF HOLY UNION

Phone: Grades: (978)448-5646

14 Main St Box 993, GROTON, MA 01450 Distance from Subject: 5.1 Miles

School Type: Regular

Affiliation: Roman Catholic

Gender: Coed Student/Teacher Ratio: 17.1 to 1

Students: 236 Student/ Homeroom Ratio: 23.6

Navy & Gold **School Colors:**

Enrollment By Grade: PK-26 K-26 1-26 2-25 3-26 4-25 5-24 6-25 7-17

LAWRENCE ACADEMY

Phone:

(978)448-6535

9 - 12

POWDER HOUSE RD, GROTON, MA 01450

School Type:

Grades:

Distance from Subject: 5.3 Miles Affiliation: Nonsectarian

Students: 382 Enrollment By Grade: 9-81 10-108 11-103 12-90

Regular Gender: Coed Student/Teacher Ratio: 8.0 to 1





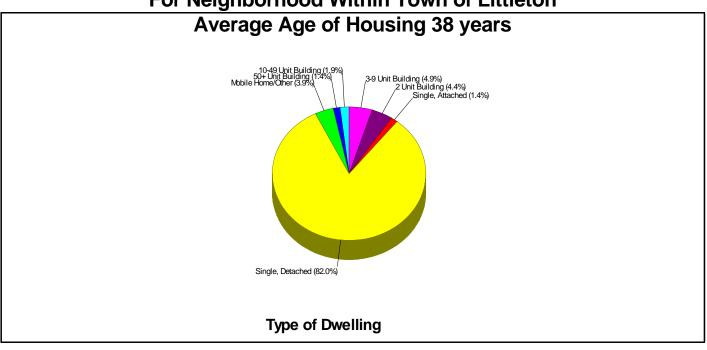
Housing Information



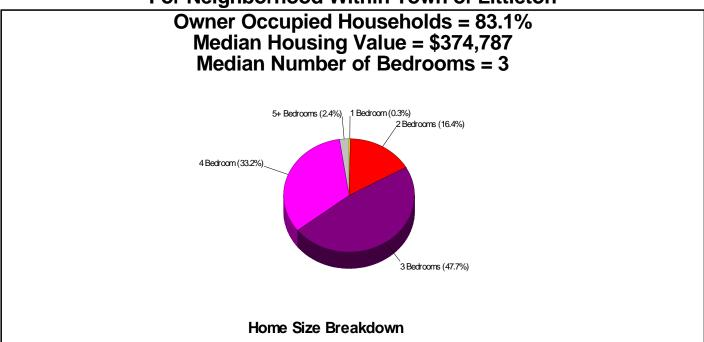
Housing Information



Housing Characteristics For Neighborhood Within Town of Littleton



Home Ownership For Neighborhood Within Town of Littleton



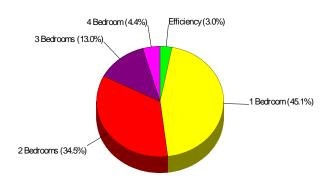


Housing Information



Rental
For Neighborhood Within Town of Littleton

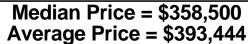


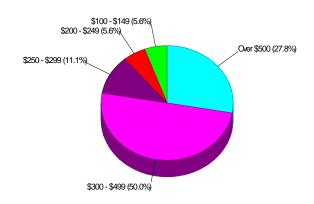


Home Size Breakdown

Home Sales Pricing Pattern

(Closest 20)





Dollars In Thousands Homes Sold In Past Year



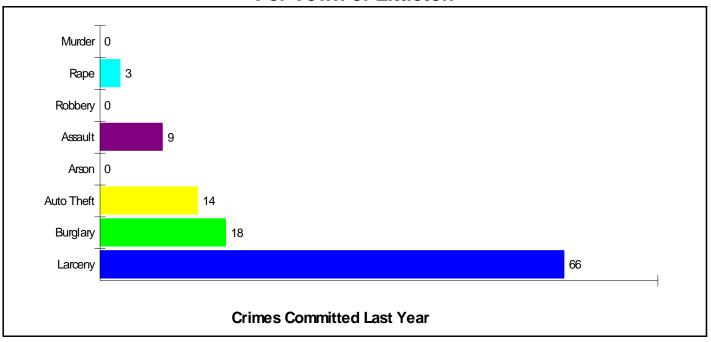
Crime Information



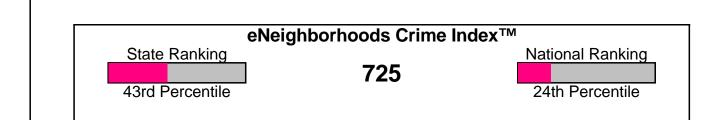
Crime Information



Crime Incidents For Town of Littleton



Crime Index For Town of Littleton



1.34% Chance Of Being The Victim Of A Crime0.15% Chance Of Being The Victim Of A Bodily Crime





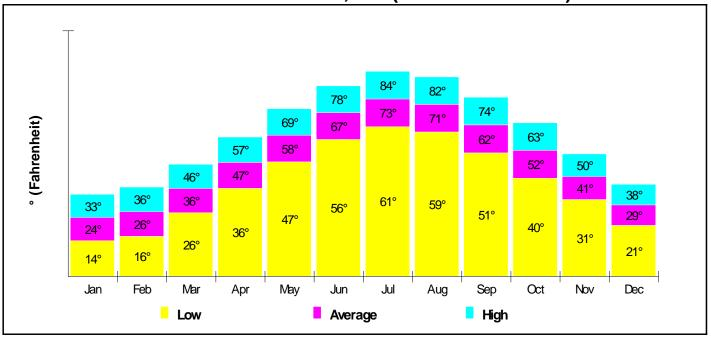
Climate Information



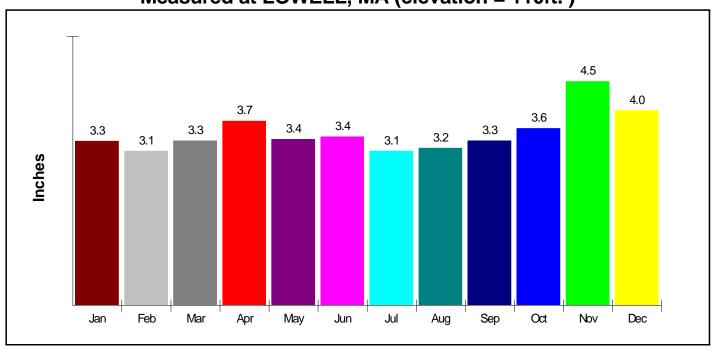
Climate Information



Temperature
Measured at LOWELL, MA (elevation = 110ft.)




Average Precipitation
Measured at LOWELL, MA (elevation = 110ft.)



Prepared by Serene Knell, BROKER, REALTOR®





Houses of Worship



Houses of Worship



Houses of Worship

SUNG KWANG PRESBYTERIAN CHURCH 147 KING ST, LITTLETON, MA 01460 Denomination: Presbyterian Churches	Phone: Distance from Subject:	(978)486-3135 0.50 miles
CONGREGATIONAL CHURCH 330 KING ST, LITTLETON, MA 01460 Denomination: Congregational Churches	Phone: Distance from Subject:	(978)486-3245 1.40 miles
ABUNDANT LIFE ASSEMBLY OF GOD 212 HARWOOD AVE, LITTLETON, MA 01460 Denomination: Assembly of God Churches	Phone: Distance from Subject:	(978)486-9511 1.40 miles
FIREHOUSE COFFEEHOUSE 19 FOSTER ST, LITTLETON, MA 01460 Denomination: Churches, Denomination Unknown	Phone: Distance from Subject:	(978)742-9957 1.40 miles
FIRST BAPTIST CHURCH LITTLETON LITTLETON CMN, LITTLETON, MA 01460 Denomination: Baptist Churches	Phone: Distance from Subject:	(978)486-4660 1.70 miles
EMMANUEL MISSIONARY BAPTIST CHURCH 139 LITTLETON RD, AYER, MA 01432 Denomination: Baptist Churches	Phone: Distance from Subject:	(978)772-2863 1.80 miles
CHURCH JESUS CHRIST LATTER DAY SAINTS 616 GREAT RD, LITTLETON, MA 01460 Denomination: Church of Jesus Christ of Latter Day Saints	Phone: Distance from Subject:	(978)486-4513 1.80 miles
NASHOBA GRACE COMMUNITY CHURCH 17 STEVENS ST, LITTLETON, MA 01460 Denomination: Churches, Denomination Unknown	Phone: Distance from Subject:	(978)486-0201 2.10 miles
HOPE NEW BAPTIST CHURCH AYER 139 SANDY POND RD, AYER, MA 01432 Denomination: Baptist Churches	Phone: Distance from Subject:	(978)772-1755 2.20 miles
CHURCH OF GOD 41 LITTLETON RD, AYER, MA 01432 Denomination: Churches of God	Phone: Distance from Subject:	(978)772-6055 2.80 miles



Houses of Worship

Denomination: Churches, Denomination Unknown



Houses of Worship

AOG SYSTEMS CORP Phone: (978)772-4085 325 AYER RD, HARVARD, MA 01451 Distance from Subject: 3.20 miles **Denomination:** Churches, Denomination Unknown SAINT ANDREW'S EPISCOPAL CHURCH (978)772-2615 Phone: FAULKNER, AYER, MA 01432 **Distance from Subject:** 3.50 miles **Denomination:** Episcopal Churches **SEEDS OF FAITH** Phone: (978)772-1884 3.50 miles AYER, MA 01432 **Distance from Subject: Denomination:** Pentecostal Churches SAINT MATTHEWS UNITED METHODIST CHURCH Phone: (978)263-2822 435 CENTRAL ST, ACTON, MA 01720 **Distance from Subject:** 3.60 miles **Denomination:** Methodist Churches **NEW SONG COMMUNITY CHURCH** Phone: (978)392-5900 65 POWER RD, WESTFORD, MA 01886 Distance from Subject: 3.80 miles





County Facts



County Facts



Income **For Middlesex County**

State Income Ranking

92nd Percentile

Median Income

\$65,540

National Income Ranking

98th Percentile

State Income Ranking

92nd Percentile

Average Income Households With Children National Income Ranking

\$108,449

99th Percentile

Population For Middlesex County

Population = 1,459,011 Land Area = 823.5 Square Miles

State Density Ranking

92nd Percentile

Population Density

Persons Per Square Mile National Density Ranking

98th Percentile

State Growth Ranking

15th Percentile

Population Growth Rate

-0.1% Annualized (Last 5 Years) National Growth Ranking

35th Percentile

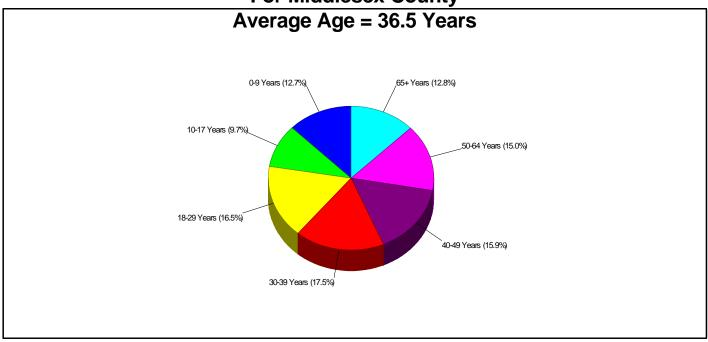
Prepared by Serene Knell, BROKER, REALTOR®



County Facts

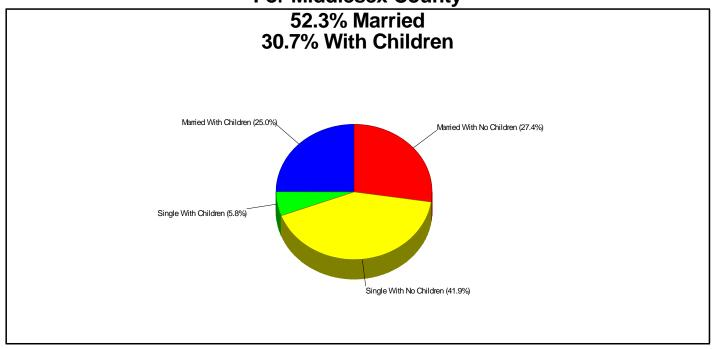


Age Breakdown For Middlesex County



Household Characteristics

For Middlesex County

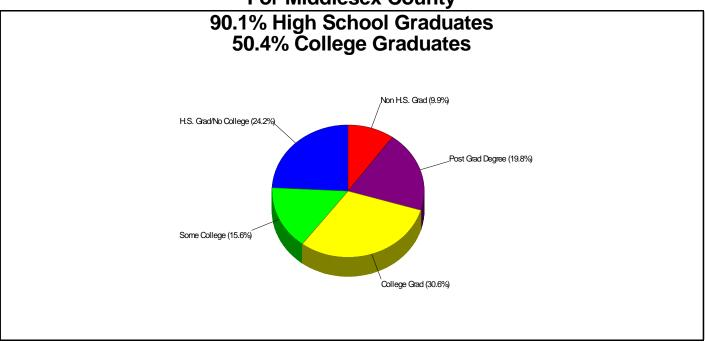




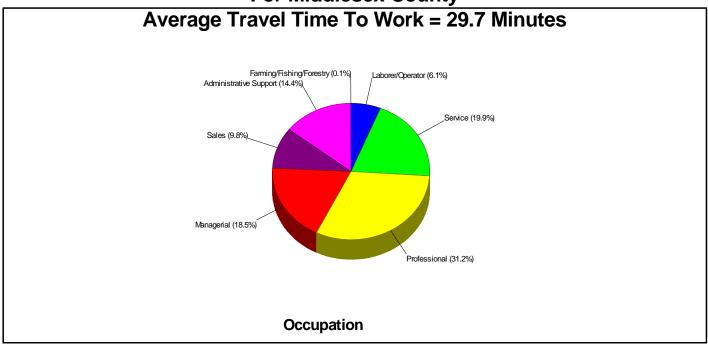
County Facts



Adult Education Level For Middlesex County



Employment For Middlesex County







State Facts



State Facts



General Facts For Massachusetts



Median Income: \$52,713 Income (W/Children): \$81,908 Population: 6,398,743

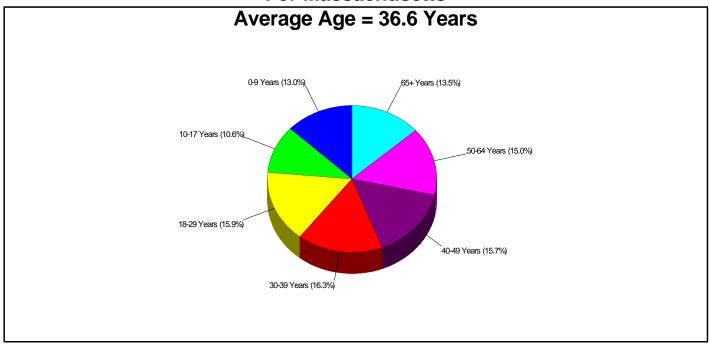
Land Area: 7,840 Square Miles
Population Density: 816 Persons Per Square Mile

Nickname: Bay State Capital: Boston

Date of Statehood: February 6, 1788

State Bird: Chickadee
State Flower: Mayflower
State Tree: American Elm

Age Breakdown For Massachusetts



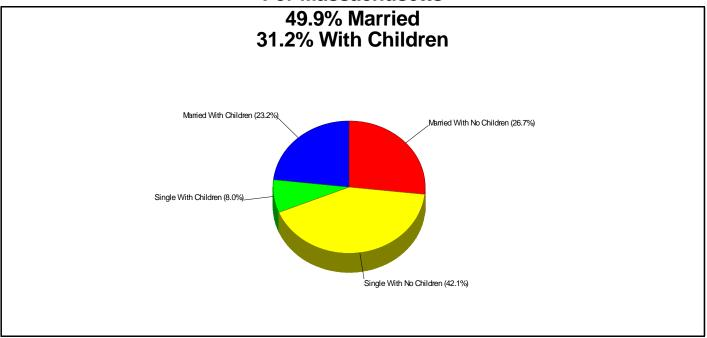


State Facts



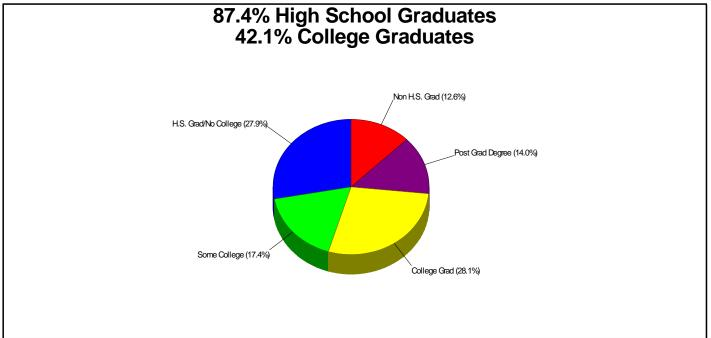
Household Characteristics

For Massachusetts



Adult Education Level

For Massachusetts





State Facts



Employment For Massachusetts

