

Neighborhood Report



Serene Knell, BROKER, REALTOR® Simply Sell Now 119 Drum Hill Rd Suite 343 Chelmsford, MA 01824 Office: 978.726.0261

Fax: 978.236.7257

email: serene@simplysellnow.com Web: www.simplysellnow.com





Personal and Professional Information



Serene Knell

Affiliation

Simply Sell Now 119 Drum Hill Rd Suite 343 Chelmsford, MA 01824

Office: 978.726.0261 Fax: 978.236.7257



Experience

Century 21 Commonwealth
Century 21 Heritage
Century 21 DeAnn Group
Boston Globe (Marketing Division)
DGA (Sr. Operation Mgr/Marketing Firm)
Radio City Music Hall (Production)
Apollo Theatre (Production/Staging)
CBS (Television Production/Line Producer)
Meadowlands Arena (Stage Manager)
Serene Hands (Neuromuscular Sports Massage Therapist)

Personal Information

Simply Sell Now is licensed in Massachusetts and New Hampshire. As licensed Realtors we are also members of Massachusetts Association of Realtors, National Association of Realtors and Northeast Association of Realtors.

L. Serene Knell was born and raised in Chelmsford, Massachusetts yet spread her wings and made her home in New York City where she worked her way up the ladder in the entertainment industry working at Radio City Music Hall, Apollo Theatre and Giants Stadium/Continental Airlines Arena as well as the Beacon and other theatrical venues in the capacity of Production Manager, Stage Manager and Director. Her ability to assess a situation and remedy any obstacles with her positive attitude and integrity raised the bar for those who worked by her and for her. Problem solving accompanied by creativity was just what the entertainment industry craved as she was hired to run television shows in Hollywood and made it her home for over seven years. Organization, engaging marketing skills and constantly reinventing herself allowed for a very successful career in such a cut throat business. Serene moved back to Chelmsford 6 years ago so her now adult son could



Personal and Professional Information



get to know his extended family and she has applied everything that has brought her success to the industry of Real Estate. Serene worked with Century 21 for many years while she assisted, educated and guided her Buyers and Sellers through each transaction. The ability to relieve their stress and ensure a negotiation goes from conception to closing is imperative for a sale or purchase of such monetary value and emotional magnitude. The art of listening is vital to being successful. Great ideas mean nothing if not executed properly. Most importantly the ability to communicate in a likable manner and encourage everyone involved to do their part successfully requires someone such as Serene to see a transaction through to the end. There is always a Buyer and there is always a Seller... it's about proactively seeking the one out for the other through every possible venue and ingenious marketing skills that are true and not just a gimmick.

Serene has also flipped many properties over the years which has given her extensive knowledge on the bones of a home. She knows what to look for that may cause a red flag when buying or selling. How to make minor changes that will give you a major return and how to properly stage a home that makes the difference of selling in a timely manner and setting your home apart from the rest. These skills made her client base grow quickly. Serene continues to educate herself so she can educate her clients and eventually she became a Broker and started Simply Sell Now.com which is exactly what it's name states. Simply Sell Now opened in April of 2007 and was created for Serene to utilize all of her creative marketing skills to enable her clients to accomplish their goals. Serene is the Broker/Owner and has chosen not to hire additional agents so she can focus on what she loves to do...work with her clients directly!

Make today a Great Day!





CARLISLE, MA





Neighborhood Facts



Neighborhood Facts



Income For Neighborhood Within Town of Carlisle

State Income Ranking

98th Percentile

\$139,884

Median Income

National Income Ranking

99th Percentile

State Income Ranking

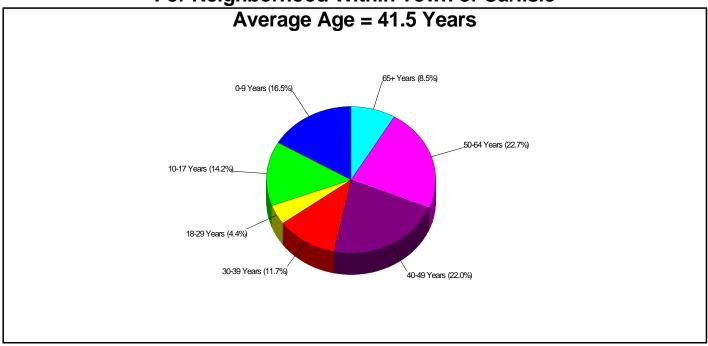
96th Percentile

Average Income Households With Children National Income Ranking

\$199,666

98th Percentile

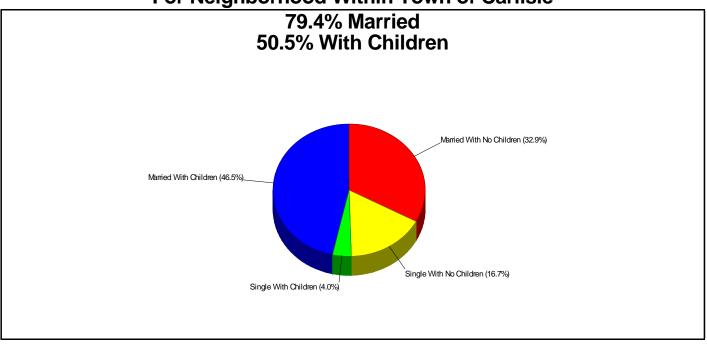
Age Breakdown For Neighborhood Within Town of Carlisle



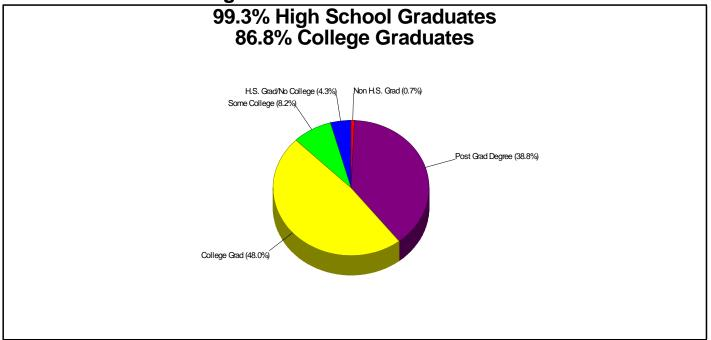
Neighborhood Facts



Household Characteristics For Neighborhood Within Town of Carlisle



Adult Education Level For Neighborhood Within Town of Carlisle

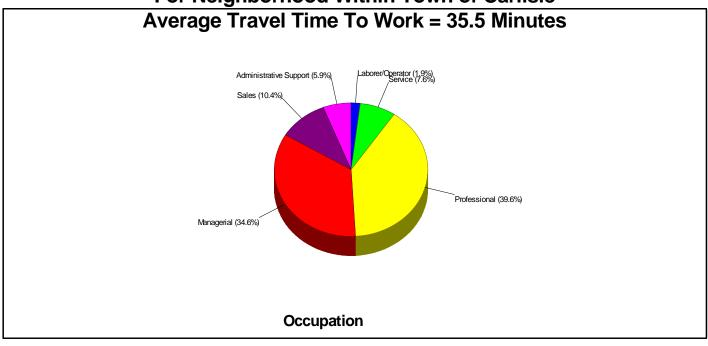




Neighborhood Facts



EmploymentFor Neighborhood Within Town of Carlisle







Area Facts





Income For Town of Carlisle

State Income Ranking

98th Percentile

Median Income

\$139,884

National Income Ranking

99th Percentile

State Income Ranking

96th Percentile

Average Income Households With Children National Income Ranking

\$199,666

98th Percentile

Population For Town of Carlisle

Population = 4,696 Land Area = 15.4 Square Miles

State Density Ranking

9th Percentile

Population Density 306

Persons Per Square Mile National Density Ranking

30th Percentile

State Growth Ranking

32nd Percentile

Population Growth Rate -0.1%

Annualized (Last 5 Years) National Growth Ranking

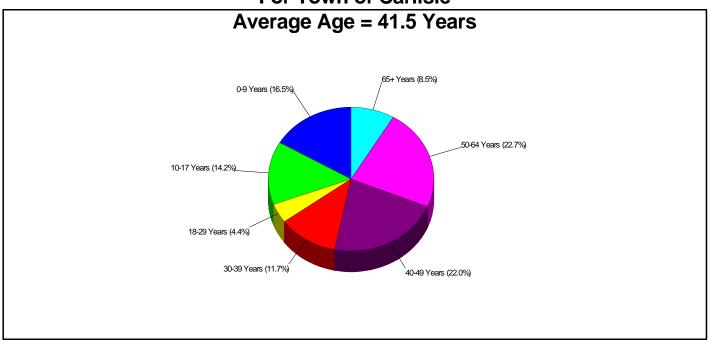
24th Percentile

Prepared by Serene Knell, BROKER, REALTOR®

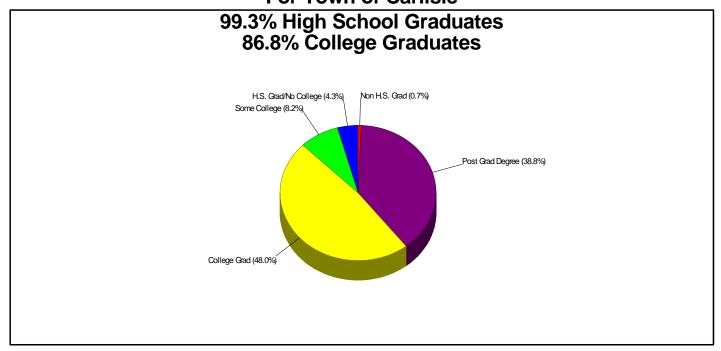




Age Breakdown For Town of Carlisle



Adult Education Level For Town of Carlisle

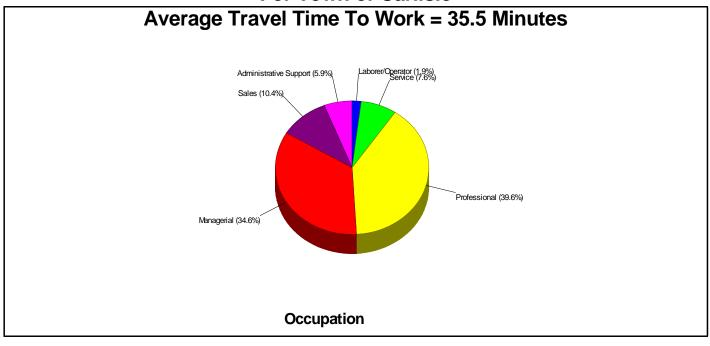




Area Facts



Employment For Town of Carlisle







School Information





General Facts FOR CARLISLE

CARLISLE 83 SCHOOL STREET CARLISLE, MA 01741

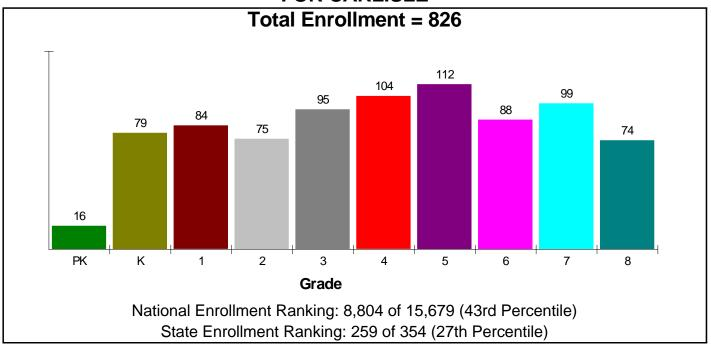
Type: (978)369-4102 Independent Local District

Grade Range: PK - 8

Schools: 1
Teacher: 69
Students: 826

Student/Teacher Ratio: 12.0 To 1
Student/Librarian Ratio: 826.0 To 1
Secondary Student/Guidance Ratio: Not Available

Student Enrollment By Grade FOR CARLISLE



Prepared by Serene Knell, BROKER, REALTOR®

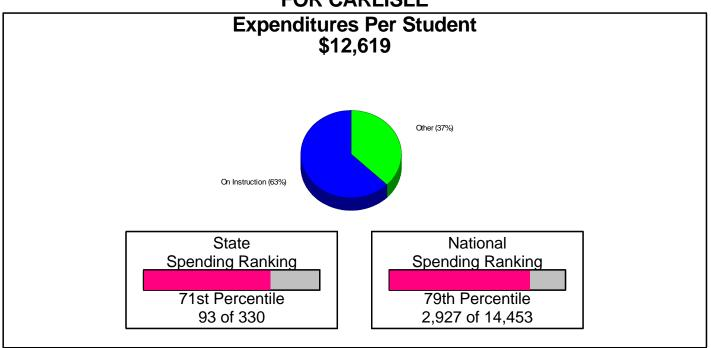




High School Statistics FOR CARLISLE

Information Not Available For This Area

School Expenditures FOR CARLISLE

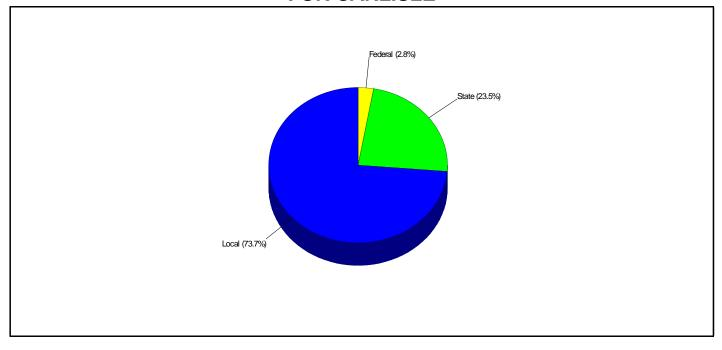


Prepared by Serene Knell, BROKER, REALTOR®





School Funding FOR CARLISLE







Public Schools for District

CARLISLE SCHOOL

83 SCHOOL STREET, CARLISLE, MA 01741

Distance from Subject: 0.1 Miles **Student/Teacher Ratio:** 11.8 to 1

Phone: (978)369-4102

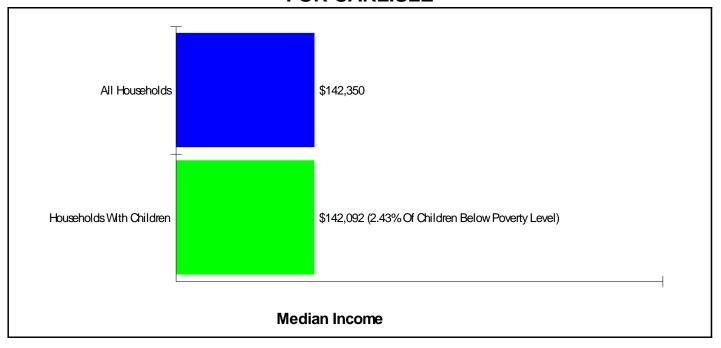
Grades: PK - 8

School Type:RegularStudents/Teachers:816/69School Colors :Gold & Royal

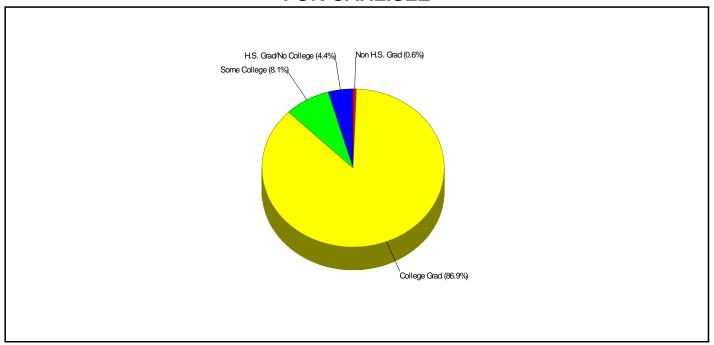




Income FOR CARLISLE



Parent Education Level FOR CARLISLE







Private Schools

Private School Enrollment= 18.54% within School District

MIDDLESEX SCHOOL

(978)371-6585 Phone:

Grades: 9 - 12

1400 Lowell Rd, CONCORD, MA 01742 Distance from Subject: 2.6 Miles Affiliation: Nonsectarian

School Type: Regular Gender: Coed Student/Teacher Ratio: 7.1 to 1

Students: Student/ Homeroom Ratio: 36.6 School Colors: Maroon & Black Enrollment By Grade: 9-61 10-88 11-91 12-89

329

Phone: (978)369-5800

> Grades: 4 - 9

THE FENN SCHOOL

516 Monument St., CONCORD, MA 01742

School Type: Distance from Subject: 3.7 Miles Gender: Affiliation: Nonsectarian Student/Teacher Ratio: 7.5 to 1 Students: Student/ Homeroom Ratio: 9.9

School Colors: Navy & Gold Enrollment By Grade: 4-49 5-47 6-56 7-58 8-55 9-32

Phone: (978)256-3831

> Grades: PK - K

135 PARKER ROAD, CHELMSFORD, MA 01824

Distance from Subject: 3.8 Miles Affiliation: Nonsectarian

CHELMSFORD CHILDRENS SCHOOL

Students: 70 Enrollment By Grade: PK-40 K-30

School Type: Early Childhood Gender: Coed

School Type:

Gender:

Student/Teacher Ratio: 16.0 to 1

Student/Teacher Ratio: 6.0 to 1

Regular

All-Male

Regular

Coed

NASHOBA BROOKS SCHOOL

(978)369-4591 Phone:

Grades: PK - 8

200 Strawberry Hill Rd, CONCORD, MA 01742

Distance from Subject: 3.9 Miles

Affiliation: Nonsectarian Students: 300

Student/ Homeroom Ratio: 20.0 **School Colors:** Royal & White

BEDFORD MONTESSORI SCHOOL

Enrollment By Grade: PK-32 K-10

Enrollment By Grade: PK-31 K-30 1-30 2-31 3-31 4-28 5-29 6-30 7-30

8-30

(781)275-3344 Phone: Grades: PK - K

School Type: Not Given Distance from Subject: 4.0 Miles Gender: Coed Affiliation: Nonsectarian Student/Teacher Ratio: 2.3 to 1

Students: 42





Private Schools

Private School Enrollment= 18.54% within School District

CHILDRENS WORLD LEARNING CENTER Phone: (978)250-1316

317 LITTLETON RD, CHELMSFORD, MA 01824 Grades: PK - K

Distance from Subject: 4.2 Miles School Type: Early Childhood
Affiliation: Nonsectarian Gender: Coed
Students: 100 Student/Teacher Ratio: 9.5 to 1

Students: 109 Student/Teacher Ratio: 9.5 to Enrollment By Grade: PK-90 K-19

KINDERCARE LEARING CENTER#654 Phone: (978)256-0561

72 BOSTON RD, CHELMSFORD, MA 01824 Grades: PK - K

Distance from Subject: 4.2 Miles

Affiliation:

Nonsectarian

School Type: Early Childhood Coed

Students: 59 Student/Teacher Ratio: 1.0 to 1
Enrollment By Grade: PK-45 K-14

CONCORD MONTESSORI SCHOOL 0 Phone: (978)371-2366

61 BIRCH DR., CONCORD, MA 01742 Grades: PK - K

Distance from Subject: 4.4 Miles

Affiliation:

Nonsectarian

School Type: Montessori

Gender: Coed

Students: 94

Student/Teacher Ratio: 4.5 to 1

Students: 94 Student/Teacher Ratio: 4.5 to 1
Enrollment By Grade: PK-85 K-9

KINDERCARE LEARNING CENTER Phone: (978)670-9070

179 BOSTON ROAD, NORTH BILLERICA, MA 01862 Grades: PK - K

Distance from Subject: 4.8 Miles

School Type:

Early Childhood

Gender:

Coed

Affiliation: Nonsectarian Gender: Coed
Students: 105 Student/Teacher Ratio: 6.6 to 1
Enrollment By Grade: PK-80 K-25

OAK MEADOW MONTESSORI SCHOOL
Phone: (978)486-9874

2 Pickard Ln, LITTLETON, MA 01460

Distance from Subject: 4.8 Miles

Grades: PK - 8

School Type: Montessori

Affiliation: Nonsectarian Gender: Coed
Students: 249 Student/Teacher Ratio: 8.1 to 1

Student/ Homeroom Ratio: 249.0

Enrollment By Grade: PK-110 K-30 1-22 2-22 3-16 4-18 5-12 6-6 7-10 8-3



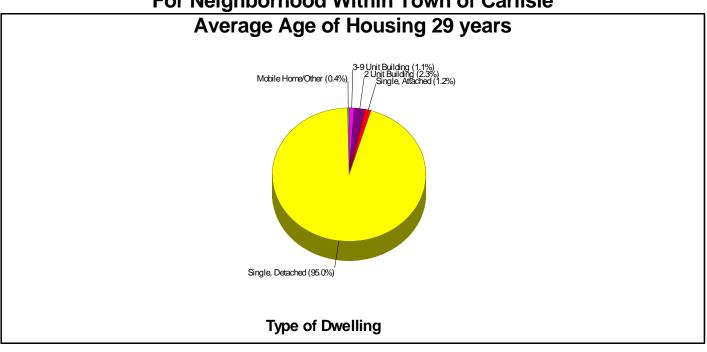
Housing Information



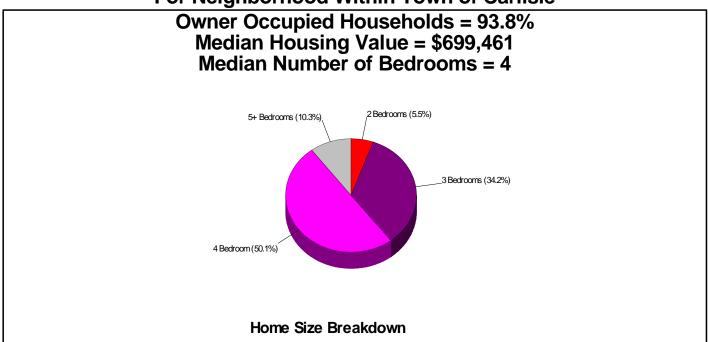
Housing Information



Housing Characteristics For Neighborhood Within Town of Carlisle



Home Ownership For Neighborhood Within Town of Carlisle

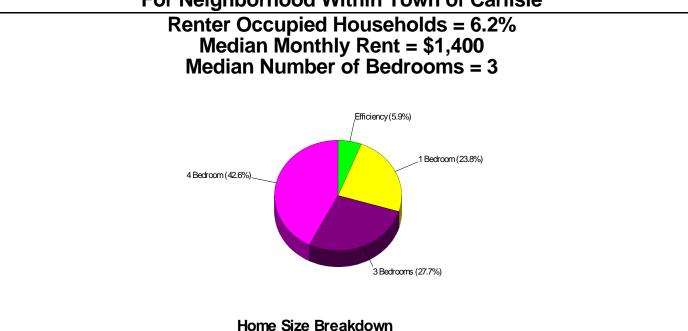




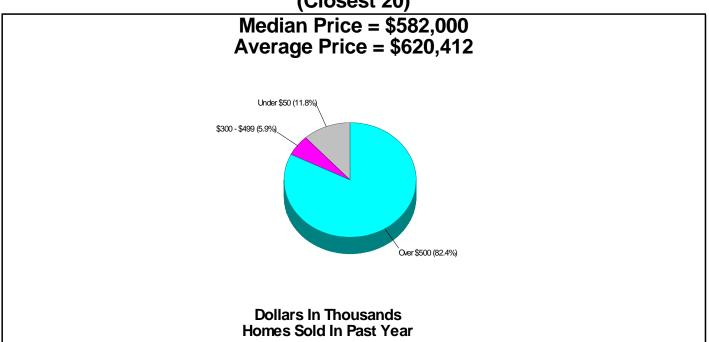
Housing Information



Rental
For Neighborhood Within Town of Carlisle



Home Sales Pricing Pattern (Closest 20)







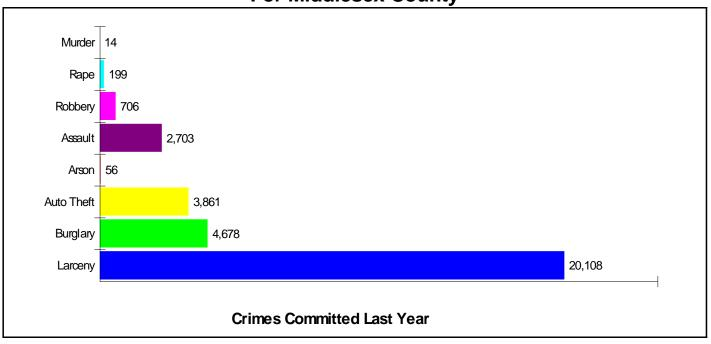
Crime Information



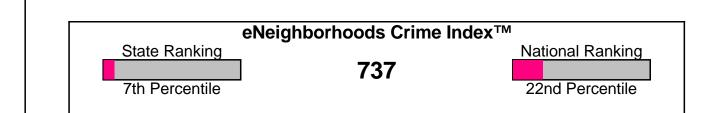
Crime Information



Crime Incidents For Middlesex County



Crime IndexFor Middlesex County



2.04% Chance Of Being The Victim Of A Crime0.23% Chance Of Being The Victim Of A Bodily Crime





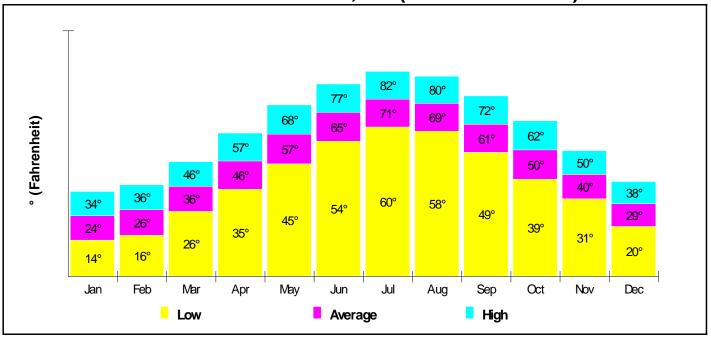
Climate Information



Climate Information

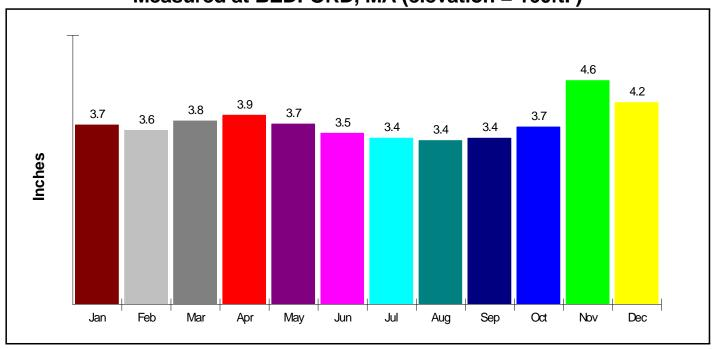


Temperature
Measured at BEDFORD, MA (elevation = 160ft.)




Average Precipitation

Measured at BEDFORD, MA (elevation = 160ft.)



Prepared by Serene Knell, BROKER, REALTOR®





Houses of Worship



Houses of Worship



Houses of Worship

FIRST RELIG SOCIETY IN CARLISLE Phone: (978)369-5180 SCHOOL, CARLISLE, MA 01741 Distance from Subject: 0.20 miles **Denomination:** Unitarian Universal Fellowship SAINT IRENE'S CATHOLIC CHURCH Phone: (781)369-9863 72 BEDFORD RD, CARLISLE, MA 01741 Distance from Subject: 0.20 miles **Denomination:** Catholic Churches (781)369-7830 CARLISLE CONGREGATION CHURCH Phone: 147 SCHOOL ST, CARLISLE, MA 01741 Distance from Subject: 0.30 miles **Denomination:** Congregational Churches FIRST BAPTIST CHURCH CHELMSFORD Phone: (978)256-8630 ACTON RD, CHELMSFORD, MA 01824 Distance from Subject: 2.90 miles **Denomination:** Baptist Churches **ANJUMAN E EZZI** Phone: (978)262-1360 246 RANGEWAY RD, NORTH BILLERICA, MA 01862 Distance from Subject: 3.00 miles **Denomination:** Churches, Denomination Unknown **IMMANUEL BAPTIST CHURCH** Phone: (978)256-6463 301 BOSTON RD, CHELMSFORD, MA 01824 Distance from Subject: 3.10 miles **Denomination:** Baptist Churches **FIRST BAPTIST CHURCH** Phone: (978)256-3484 3 MAPLE RD, CHELMSFORD, MA 01824 Distance from Subject: 3.20 miles **Denomination:** Baptist Churches ALDERSGATE UNITED METHODIST CHURCH (978)256-9400 Phone: 242 BOSTON RD, CHELMSFORD, MA 01824 Distance from Subject: 3.30 miles **Denomination:** Methodist Churches **LUTHERAN CHURCH OF THE SAVIOR** Phone: (781)275-6013 426 DAVIS RD, BEDFORD, MA 01730 Distance from Subject: 3.70 miles **Denomination:** Lutheran Churches **BOSTON BUDDHA VARARAM TEMPLE** Phone: (781)271-0989 125 NORTH RD, BEDFORD, MA 01730 Distance from Subject: 3.90 miles



Denomination: Churches, Denomination Unknown

Houses of Worship

Denomination: Church of Jesus Christ of Latter Day Saints



Houses of Worship

VISION NEW ENGLAND Phone: (978)929-9800 468 GREAT RD, ACTON, MA 01720 Distance from Subject: 4.00 miles **Denomination:** Covenant & Evangelical Churches FIRST BAPTIST CHURCH BEDFORD (781)275-8151 Phone: 151 CONCORD RD, BEDFORD, MA 01730 **Distance from Subject:** 4.00 miles **Denomination:** Baptist Churches **BETHEL CHRISTIAN CHURCH & SCHL** Phone: (978)692-1628 73 LITTLETON RD, WESTFORD, MA 01886 Distance from Subject: 4.20 miles **Denomination:** Pentecostal Churches **CHINESE CHRISTIAN INTERNET** (978)250-7388 197 LITTLETON RD, CHELMSFORD, MA 01824 Distance from Subject: 4.30 miles **Denomination:** Churches, Denomination Unknown **CHURCH OF JESUS CHRIST OF LDS** Phone: (978)667-7663 70 CONCORD RD, BILLERICA, MA 01821 Distance from Subject: 4.30 miles





County Facts



County Facts



Income **For Middlesex County**

State Income Ranking

92nd Percentile

Median Income

\$65,540

National Income Ranking

98th Percentile

State Income Ranking

92nd Percentile

Average Income Households With Children National Income Ranking

\$108,449

99th Percentile

Population For Middlesex County

Population = 1,459,011 Land Area = 823.5 Square Miles

State Density Ranking

92nd Percentile

Population Density

Persons Per Square Mile National Density Ranking

98th Percentile

State Growth Ranking

15th Percentile

Population Growth Rate

-0.1% Annualized (Last 5 Years) National Growth Ranking

35th Percentile

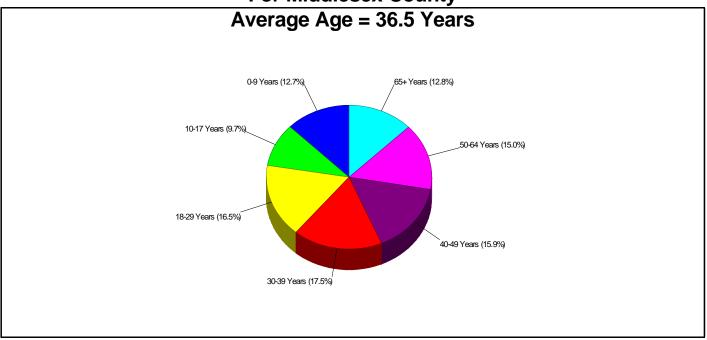
Prepared by Serene Knell, BROKER, REALTOR®



County Facts

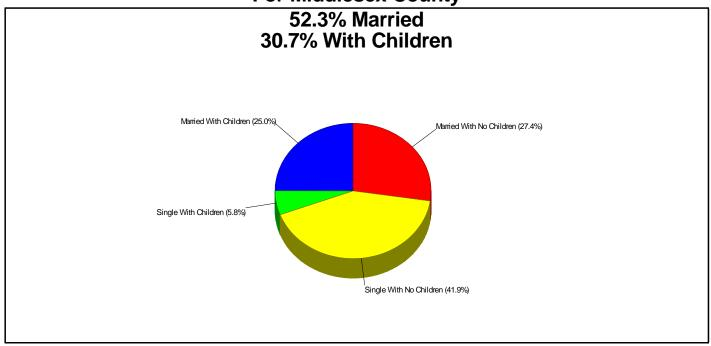


Age Breakdown For Middlesex County



Household Characteristics

For Middlesex County

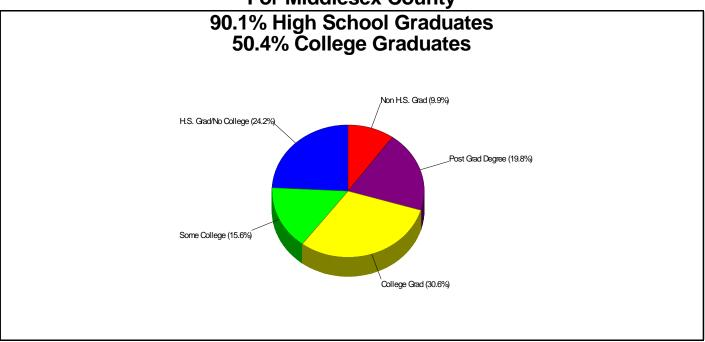




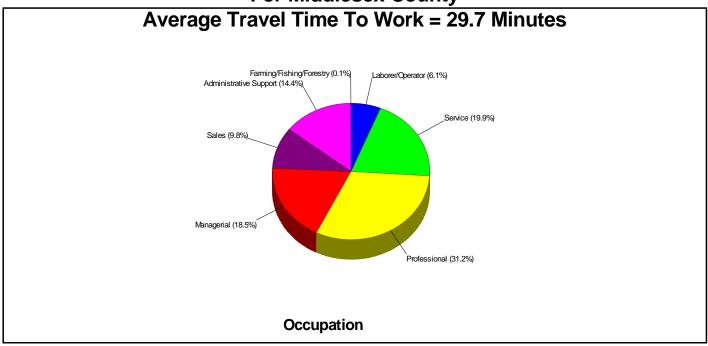
County Facts



Adult Education Level For Middlesex County



Employment For Middlesex County







State Facts



State Facts



General Facts For Massachusetts



Median Income: \$52,713 Income (W/Children): \$81,908 Population: 6,398,743

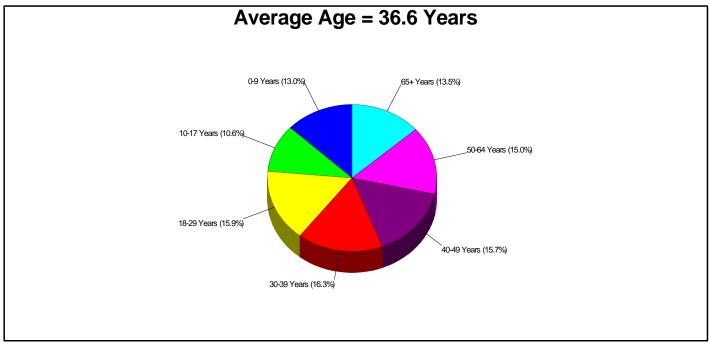
Land Area: 7,840 Square Miles
Population Density: 816 Persons Per Square Mile

Nickname: Bay State Capital: Boston

Date of Statehood: February 6, 1788

State Bird: Chickadee
State Flower: Mayflower
State Tree: American Elm

Age Breakdown For Massachusetts



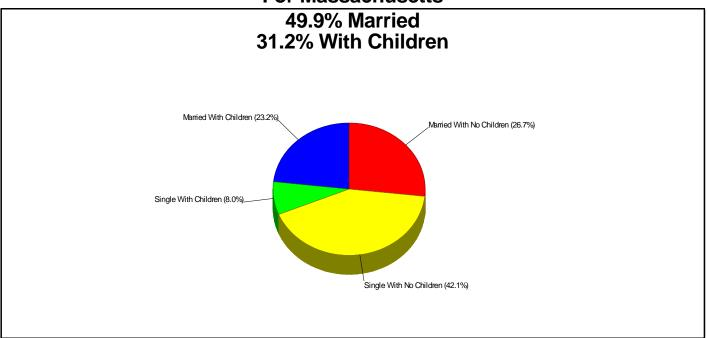


State Facts



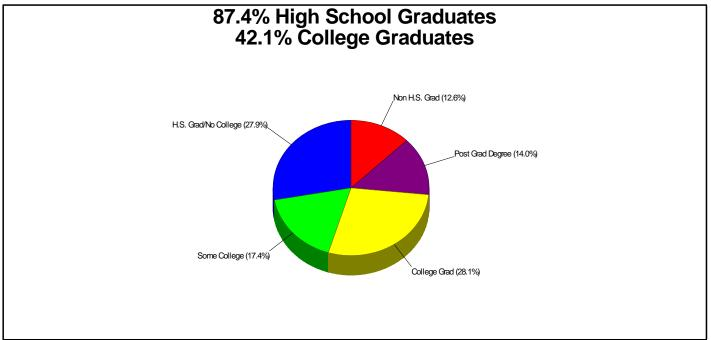
Household Characteristics

For Massachusetts



Adult Education Level

For Massachusetts





State Facts



Employment For Massachusetts

